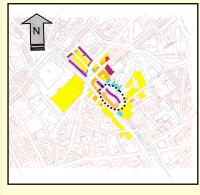


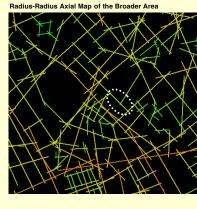
Housing Morphology in Clerkenwell

Catherine Griffiths Court

Fieldwork & Analysis carried out by Alfredo Gutierrez and Konstantinos Ioannidis

Land Use Map (estate plus surrounding buildings)





Background Information

22 families

-This complex was built as a council estate approx. in the late 70's or early 80's. -Easily accessible by means of public transport or otherwise. -Low-rise scheme, provides shelter for

Notes:

Notes: -Busy area, partly commercial, partly residential. -Ciobally and locally well integrated. -Pedestrian character of the front through-path makes the estate busy but with very low noise pollution

Value Variable Mean Global Integration (Radius n) Mean Local Integration (Radius 3) Mean Depth from Most Integrated 1.257 Mean Integration (Radius-Radius) No. of Cul-de-sacs (connectivity= 1.445





Estate Land Use Pie Charts: 100% Residential

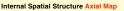



(EHCS) Housing unit Type	small terraced houses - low rise purpose built flats
Purpose built/converted	purpose built
Year of original building	-
Year of conversion	-
(EHCS) ageband	post 1980
Total site area	3351
No. of storeys	2/4
Total area of building foot print	969
no. of car parking spaces	18
no of dwelling entrances	4
no of non-residential entrances	0

Land Use Map (estate only)









Variable	Value
No. of internal axial lines	3 (system: 54)
No. of convex spaces	24
Ratio of axial lines/convex spaces	0.125
Mean Global Axial Integration	1.8966 (system: 1.6138)
Mean Global Convex Integration	8.758
Maze index	1.565 (system: 1.862)
No-neighbours score	1.866
Separation index	1
Constitutedness rate	9%
Neighbourliness score	1
Interface decomposition score	1.067

-Complex provides a highly integrated path for its immediate urban context -Perhaps because of the multiplicity of activities taking pace in the area, the level of busyness of the front path is extremely high during work hours. -Although the visual relation of the complex with the environment is strong, the physical transition from the outside to the inside of the flats is more 'fragmented' due to the front yards



Flat Types . . А в .